2022 Metro Latino GDP Report

Miami - Fort Lauderdale - West Palm Beach



generously funded by the Bank of America Charitable Foundation

An Economic and Demographic Profile of the Miami (MIA) Metro Area

June 29, 2022

How Latinos Support the Miami Economy

> Past Present Future



Past: How Did Latinos Support the Miami Economy?



The National Old Trail West, 1839






The National Old Trail West, 1839



"THIS, THE FIRST MILITARY ROAD IN AMERICA, BEGINNING AT ROCK CREEK AND ...LEADING OUR PIONEERS ACROSS THIS CONTINENT TO THE PACIFIC"

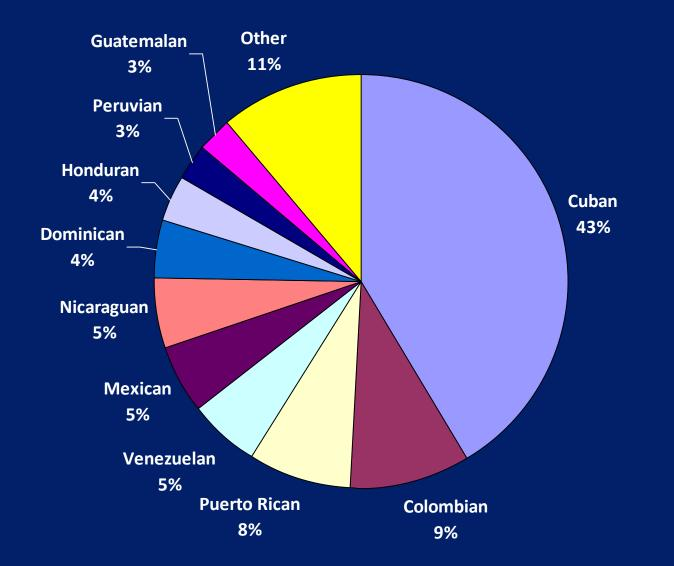


The American Narrative: West into the Wilderness





Latino National Origin, Miami Metro 2018




Center for Economic Research & Forecasting: 2022 Metro Latino GDP Report Source: CESLAC Tabulations of American Community Survey Data (2018)



300 Years of Shared Economic-Political Life



Current Historical Narrative Ponce de Leon, 1513-1960



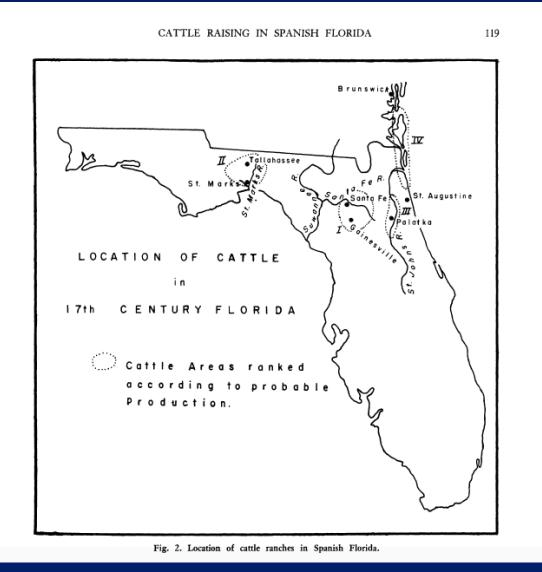




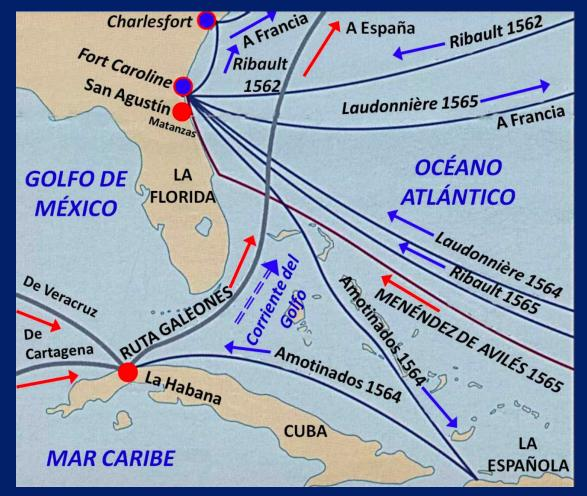
Ponce de Leon Brings Florida into Global Economy, 1513



Ranchos in Florida

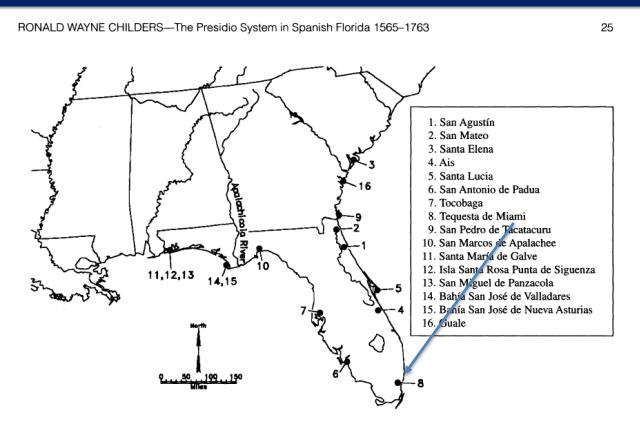


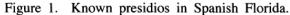
Florida's Importance to New Spain, 1521-1821





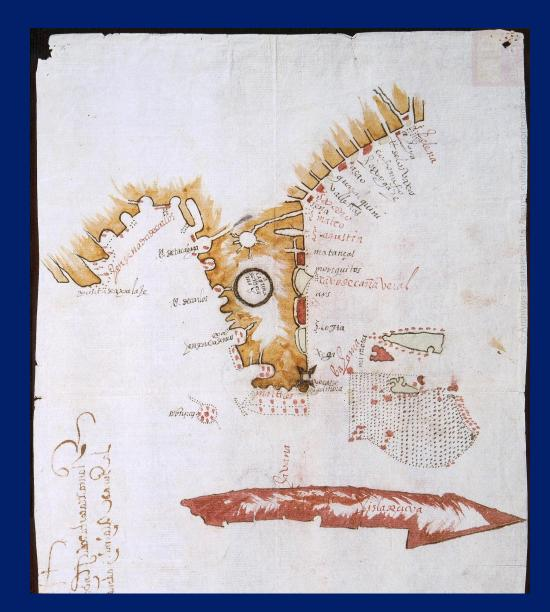
Presidios in Florida, 1565-1763



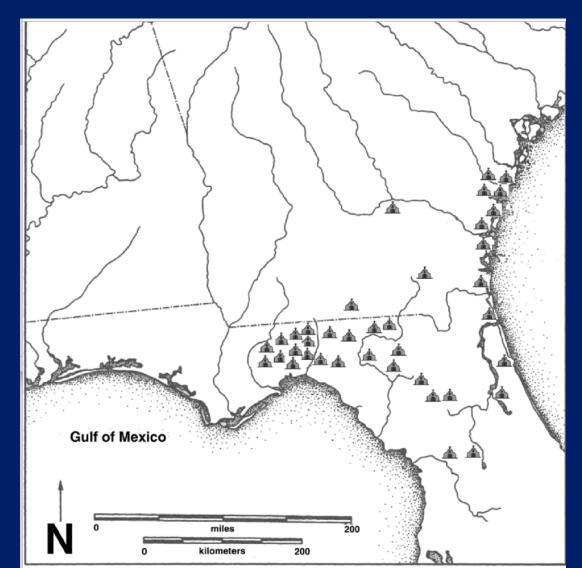




"Mapa de la Florida y...de Maimi donde ha de hacer un fuerte" 1601



Missions in Florida and Georgia circa 1650



Camino Real in Florida, circa 1585



Red bells represent approximate locations of known Spanish missions along the Camino Real.

From Florida to Cuba 1764, 1772, 1774

(b) 1752-1760. Correspondence regarding supplies furnished at St. Augustine by Guillermo Walton.

(c) 1764, 1772, 1774. Listas de familias de Indios de Florida alojadas en Guanabacoa (Cuba).

(d) 1781-1791. Copies of reales ordenes directed to Pensacola, of which

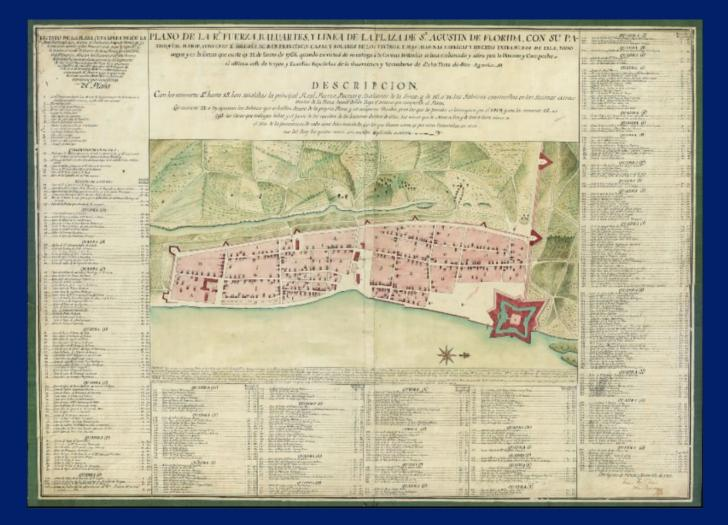
Lists of Indian families from Florida housed in Guanabacoa (Cuba)



Florida to Cuba and Back to Florida 1764-1784 British Take La Habana



Evacuation of San Agustin 1764





Floridanos in Matanzas Province, 1764-1784




Evacuation of San Agustin 1764 Return to San Agustin, 1784





José Mariano Hernandez, Member of Congress, 1823





Novo-Hispanos created #1 Economy in the World 1513-1821



2022 How Do Latinos Support the Miami Metro Economy? Present

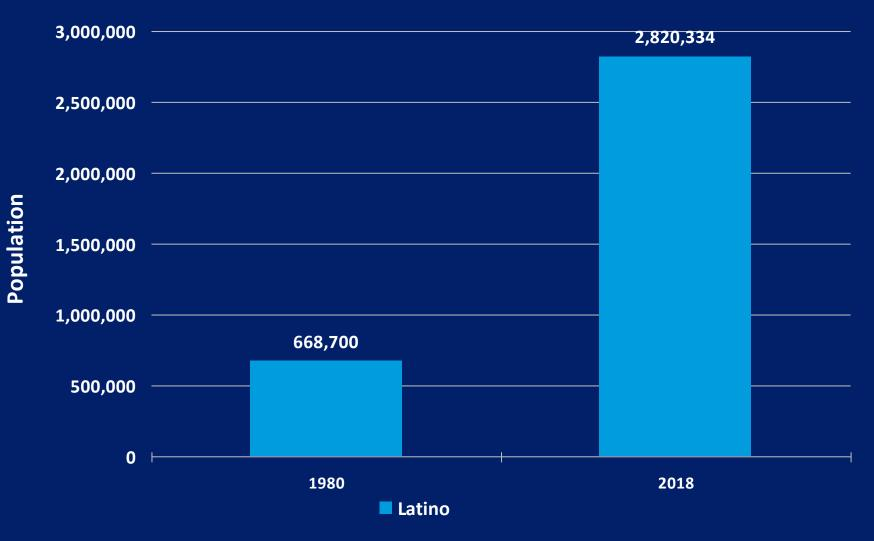


Latino Population Change, Miami Metro 1980-2018

• 668,700 in 1980



Latino Population Change, Miami Metro 1980-2018



Center for Economic Research & Forecasting: 2022 Metro Latino GDP Report Source: CESLAC Tabulations of American Community Survey Data (1980, 2018)



Latino Population Change, Miami Metro 1980-2018

- 668,700 in 1980
- 2,820,334 in 2018
- 321.8% growth 1980-2018

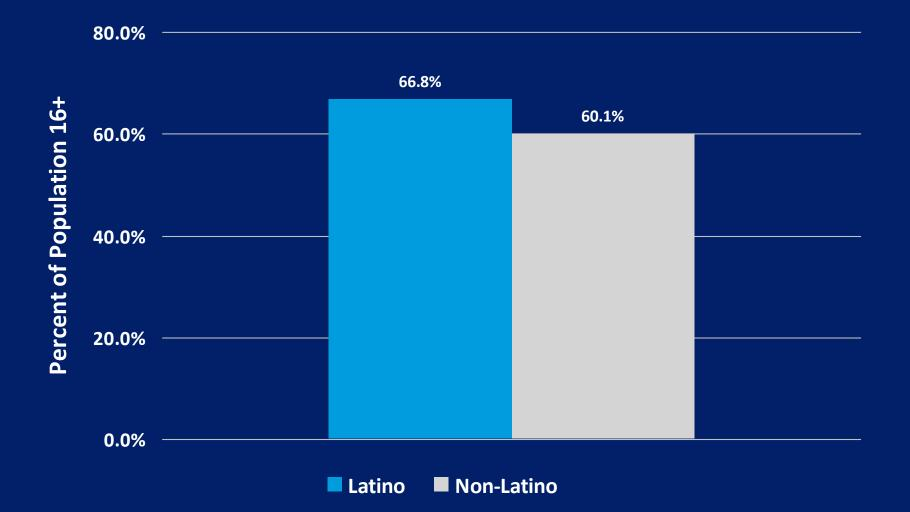


Shared Latino Experience in Miami Metro

• High labor force participation



Latino Labor Force Participation, Miami Metro 2018



Center for Economic Research & Forecasting: 2022 Metro Latino GDP Report Source: CESLAC Tabulations of American Community Survey Data (2018: EMP+UNEMP+MIL/POPge16)



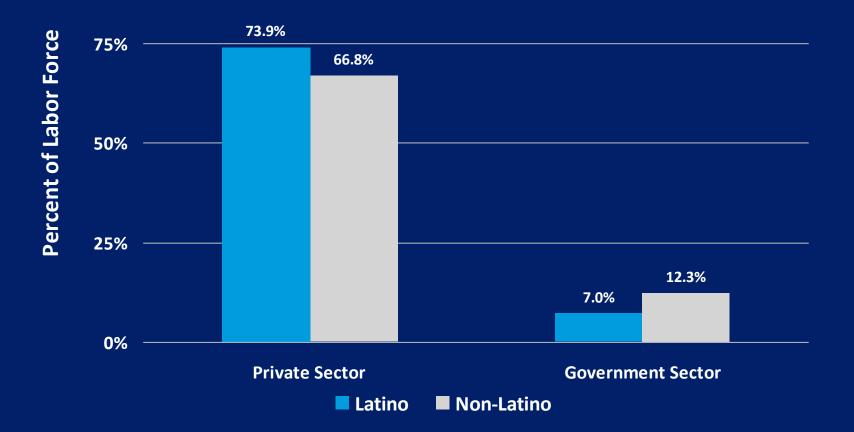
Shared Latino Experience in Miami Metro

- High labor force participation
- High private sector employment



Self-Sufficiency – Private and Government Sector Employment, Latino and Non-Latino, Miami Metro 2018

100%



Center for Economic Research & Forecasting: 2022 Metro Latino GDP Report Source: CESLAC Tabulations of American Community Survey Data (2018)

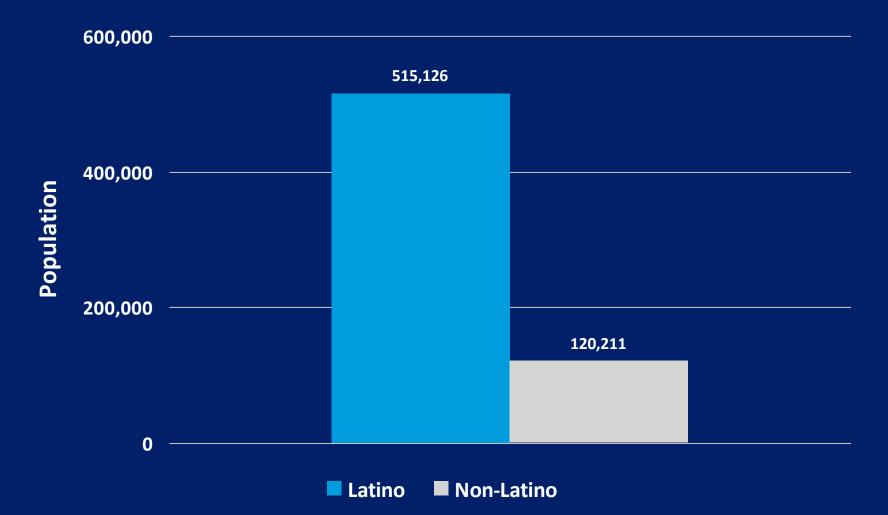


Shared Latino Experience in Miami Metro

- High labor force participation
- High private sector employment
- Population growth



Latino Population Change, Miami Metro 2010-2018



Center for Economic Research & Forecasting: 2022 Metro Latino GDP Report Source: CESLAC Tabulations of American Community Survey Data (2010, 2018)

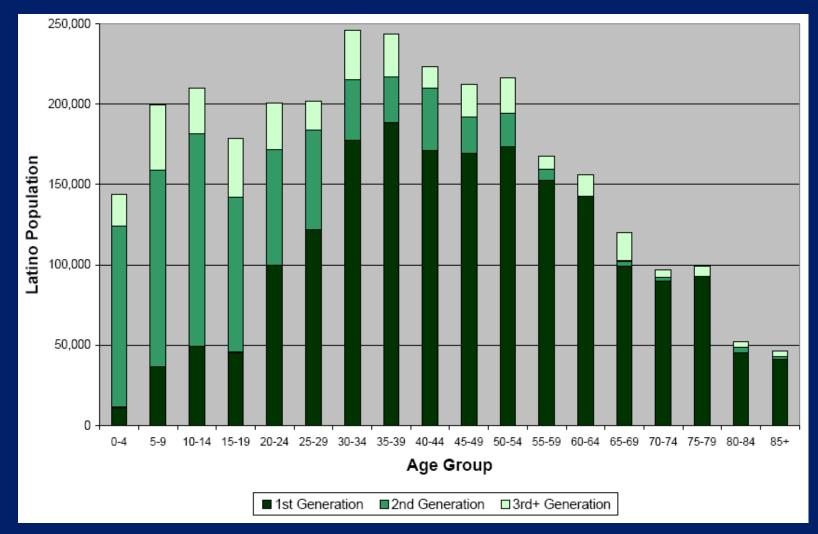


Shared Latino Experience in Miami Metro

- High labor force participation
- High private sector employment
- Population growth
- Growth due to births, not immigration



Three Generations: Latino Population by Age Group, Miami Metro 2018



Center for Economic Research & Forecasting: 2022 Metro Latino GDP Report Source: CESLAC Tabulations of the Current Population Survey (CPS), March Supplement (2018)



Shared Latino Experience in Miami Metro

- High labor force participation
- High private sector employment
- Population growth
- Growth due to births, not immigration
- Young workers enter labor force

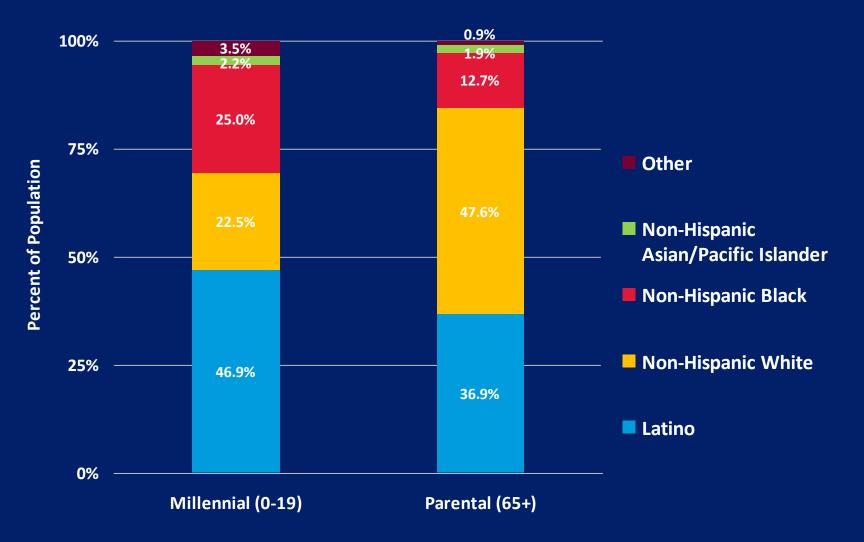


Younger Latinos, Older Non-Hispanic Whites, Miami Metro 2018

- Elderly majority are non-Hispanic White
- Youth majority are Latino



Millennial and Parental Age, By Race/Ethnicity, Miami Metro 2018



Center for Economic Research & Forecasting: 2022 Metro Latino GDP Report Source: CESLAC Tabulations of American Community Survey Data (2018)



Shared Latino Experience in Miami Metro

- High labor force participation
- High private sector employment
- Population growth
- Growth due to births, not immigration
- Young workers enter labor force
- Rising educational levels compared to parents

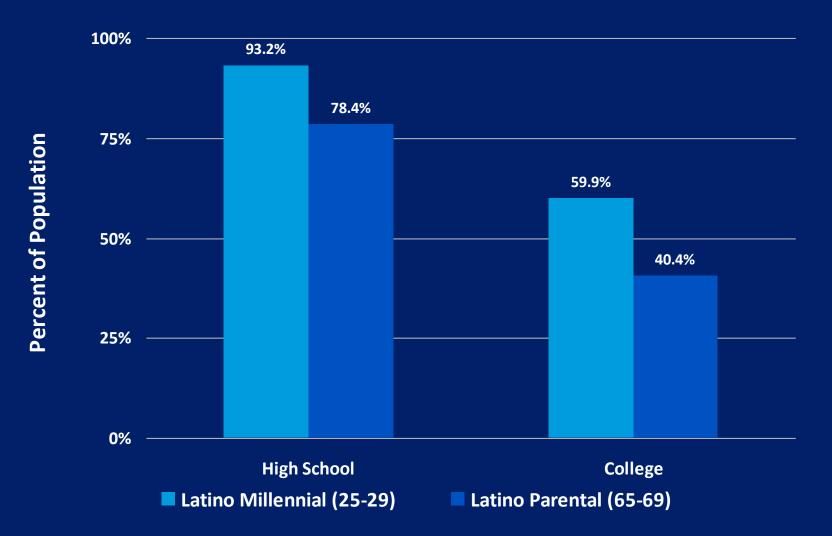


Educational Increase, Latino Millennials over Latino Parental Generation, Miami Metro 2018

- Higher percent are high school graduates
- Higher percent attending college



Latino High School and College Attendance, Millennial and Parental Generation, Miami Metro 2018



Center for Economic Research & Forecasting: 2022 Metro Latino GDP Report Source: CESLAC Tabulations of American Community Survey Data (2018)

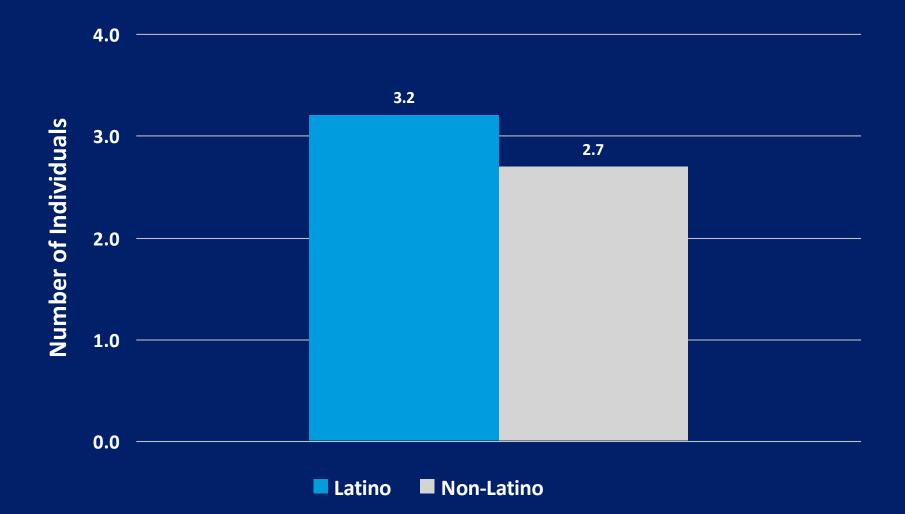


Shared Latino Experience in Miami Metro

- High labor force participation
- High private sector employment
- Population growth
- Growth due to births, not immigration
- Young workers enter labor force
- Rising educational levels compared to parents
- Larger household size



Average Household Size, Latino and Non-Latino Miami Metro 2018



Center for Economic Research & Forecasting: 2022 Metro Latino GDP Report Source: CESLAC Tabulations of American Community Survey Data (2018: Population/Occupied HH)



Geography, Miami Metro

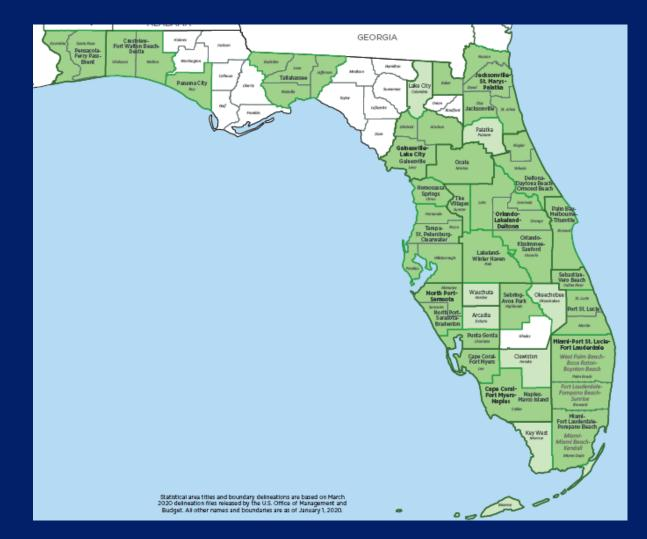


Center for Economic Research & Forecasting: 2022 Metro Latino GDP Report

Source: https://www2.census.gov/programs-surveys/metro-micro/reference-maps/2020/state-maps/12_Florida_2020.pdf



Geography, Metros in Florida



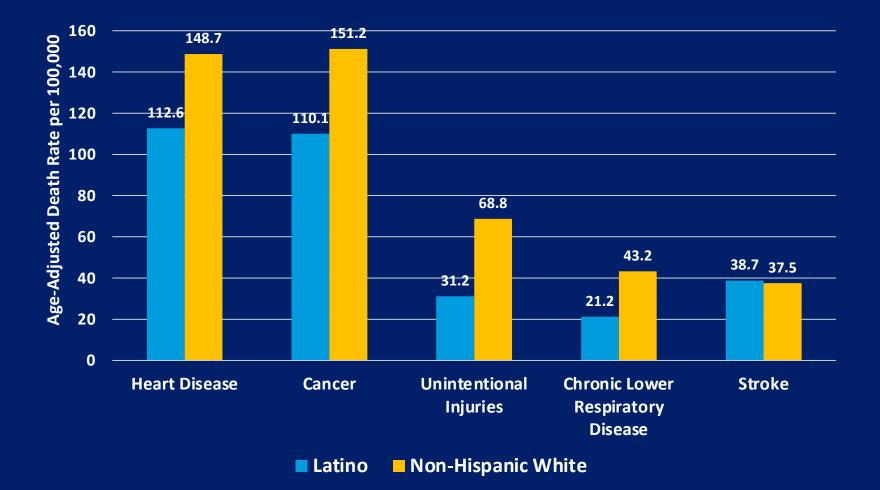
Center for Economic Research & Forecasting: 2022 Metro Latino GDP Report Source: https://www2.census.gov/programs-surveys/metro-micro/reference-maps/2020/state-maps/12_Florida_2020.pdf

Healthy Profile, Florida 2018

• Lower death rates



Age-Adjusted Death Rates, Latino and Non-Hispanic White, Florida 2018



Center for Economic Research & Forecasting: 2021 State Latino GDP Report Source: CESLAC Tabulations of NCHS Underlying Cause of Death Data, CDC WONDER Database (2018)

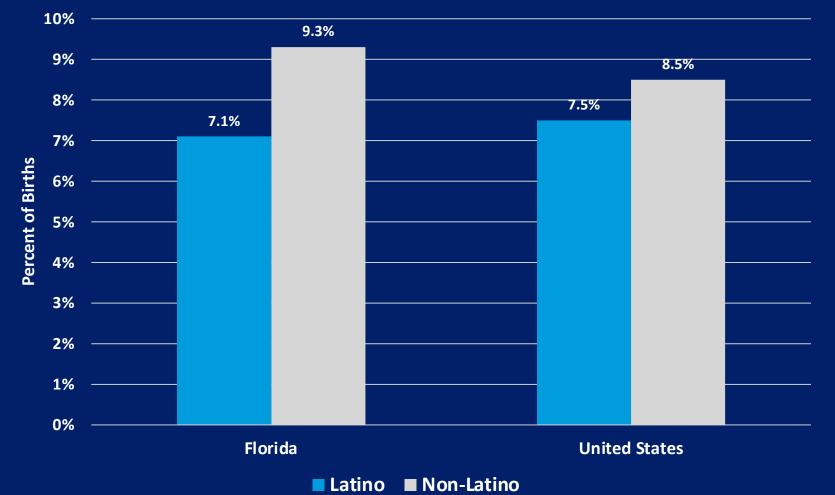


Healthy Profile, Florida 2018

- Lower death rates
- Fewer low birth weight babies



Healthy Babies – Percent Born with Low Birth Weight, Latino and Non-Latino, Florida and United States 2018



Center for Economic Research & Forecasting: 2021 State Latino GDP Report Source: CESLAC Tabulations of NCHS Underlying Cause of Death Data, CDC WONDER Database (2018)

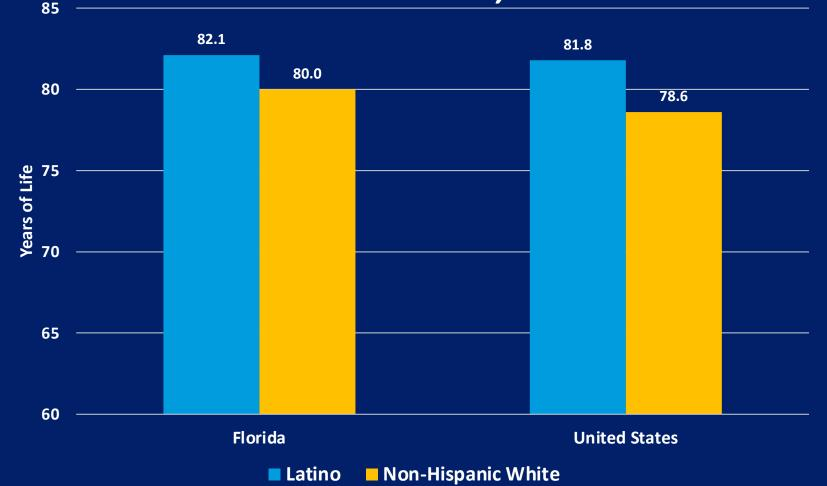


Healthy Profile, Florida 2018

- Lower death rates
- Fewer low birth weight babies
- Longer life expectancy



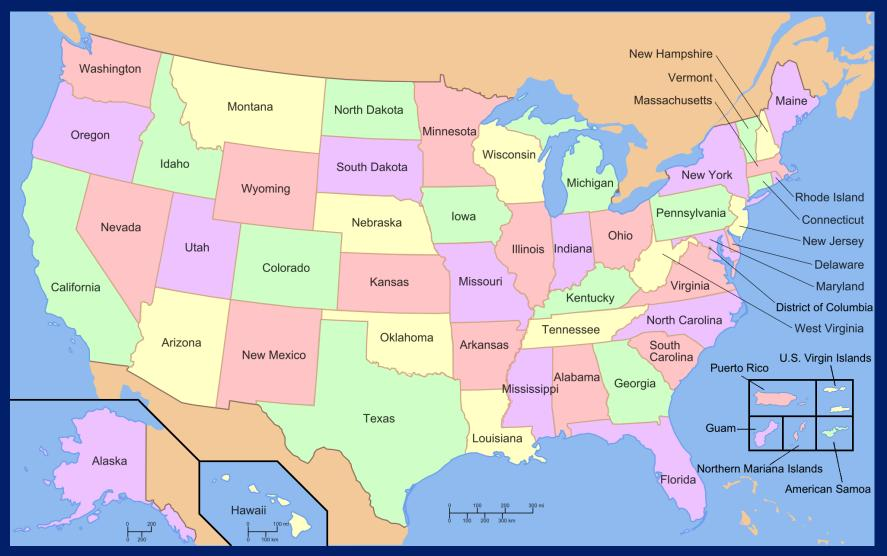
Healthy Profile – Life Expectancy, Latino and Non-Hispanic White, Florida and United States, 2018



Center for Economic Research & Forecasting: 2021 State Latino GDP Report Source: CESLAC Tabulations of Robert Wood Johnson Foundation Data (2018)



Geography, States in the U.S.



Center for Economic Research & Forecasting: 2022 Metro Latino GDP Report Source: https://commons.wikimedia.org/w/index.php?curid=81990933

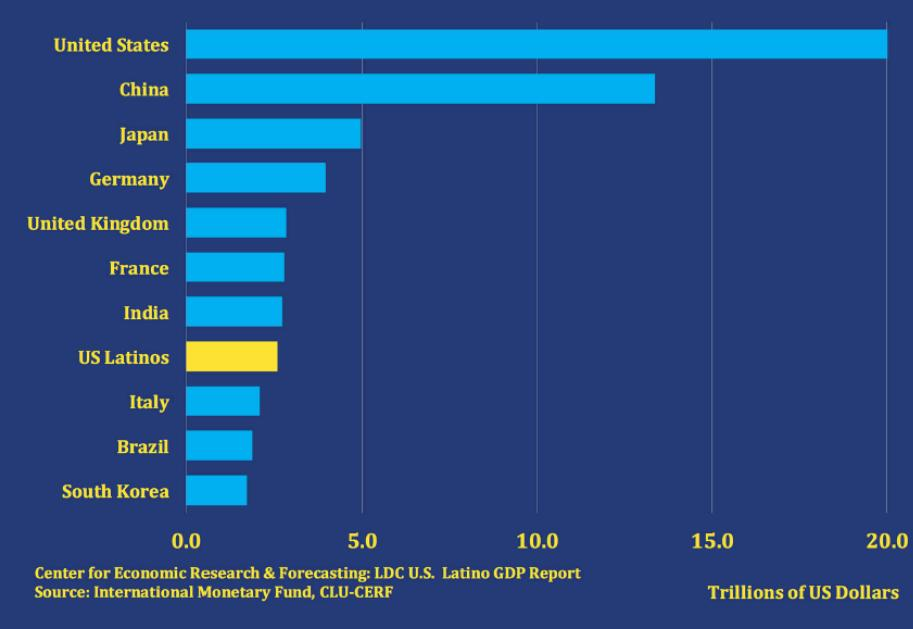
BANK OF AMERICA 🖤

The Future


 Largely immigrant parents created world's 8th largest economy.



Gross Domestic Product - 2018



Three Generations: Latino Population by Age Group, Miami Metro 2018



Center for Economic Research & Forecasting: 2022 Metro Latino GDP Report Source: CESLAC Tabulations of the Current Population Survey (CPS), March Supplement (2018)



The Future

- Largely immigrant parents create world's 8th largest economy.
- What kind of economy will their highly educated, US citizen, bilingual children create?



The End